State: <u>KARNATAKA</u>

Agriculture Contingency Plan for District: <u>BIJAPUR</u>

1.0	District Agriculture profile								
1.1	Agro-Climatic/Ecological Zone								
	Agro Ecological Sub Region (ICAR)	Deccan Plateau, hot semi arid ecosub region (6.1)							
	Agro-Climatic Region (Planning Commission)	Southern Plateau and Hill Region (X)							
	Agro Climatic Zone (NARP)	Northern Dry Zone (KA-3)							
	List all the districts or part thereof falling under the NARP Zone		, Bagalkot, Gadag, Bellary, Koppal , Dharwad, Raichur, Davanagere						
	Geographic coordinates of district	Latitude	Longitude		Altitude				
		16° 49' N	75° 43' E		593 .0 m				
	Name and address of the concerned ZRS/ ZARS/ RARS/ RRS/ RRTTS	Regional Agricultural Research Station, P. B.No. 18 BIJAPUR - 586 101							
	Mention the KVK located in the district	Krishi Vigyan Kendra, B	ijapur						
1.2	Rainfall	Average (mm)	Normal Onset		Normal Cessation				
	SW monsoon (June-Sep):	387.5	2 nd week of June						
	NE Monsoon (Oct-Dec):	130.0			4 th week of October to 4 th week of November				
	Winter (Jan- Feb)	6.8	-		-				
	Summer (Mar-May)	56.1	-		-				

Annual	594.4	-	-
1			

1.3	Land use pattern of the district	Geographical area	Forest area	Land under non- agricultural use	Permanent pastures	Cultivable wasteland	Land under Misc. tree crops and groves	Barren and uncultivable Land	Current fallows	Other fallows
	Area ('000 ha)	1053.5	2.0	35.8	9.6	5.5	1.3	29.1	85.3	5.7

1.4	4 Major Soils Area ('0		Percent (%) of total
	Medium black soils	401.3	40
	Shallow black soils	262.5	26
	Deep black soils	234.2	23
	Red loamy soils	48.1	5
	Red sandy soils	20.2	2
	Red and black mixed soils	33.4	3
1.5	Agricultural land use	Area ('000 ha)	Cropping intensity %
	Net sown area	872.5	122.1
	Area sown more than once	192.7	
	Gross cropped area	1065.3	

	Irrigation	Area ('000 ha)	Per cent (%	()	
	Net irrigated area	237.4	27		
-	Gross irrigated area	294.0			
-	Rainfed area	635.2			
-	Sources of Irrigation	Number	Area ('000	ha)	% area
Ī	Canals	NA	72	.6	26.1
=	Tanks	NA	4.	1	1.5
-	Open wells	NA	56	.0	24
Ī	Bore wells	NA	75	.2	27.0
-	Lift irrigation	NA	-		-
Ī	Microirrigation				
Ī	Other sources	NA	19.2	213	6.9
-	Total irrigated area		278	3.2	100.0
-	Pumpsets	NA			
Ī	No. of Tractors	NA			
Ī	Groundwater availability and use	No. of blocks	% area	Quality of	of water
ľ	Over exploited	-	41	Except at	t localized patches and all along Don River in Bijapur district, th ater quality is under Excellent, good and permissible classes.
Ī	Critical	-	13	groundwa	ater quanty is under Extenent, good and permissible classes.
ŀ	Semi- critical	-	23	-	
ŀ	Safe	-	23	-	
-	Wastewater availability and use		23	1	

*NA=Not available

1.7 Area under major field crops & horticulture etc. (2008-09)

1.7	Major Field Crops cultivated		Area ('000 ha)*								
		Kharif		Rabi	Rabi		Total				
		Irrigated	Rainfed	Irrigated	Rainfed						
	Sunflower	-	109.4	-	109.2	3.4	222.1				
	Sorghum	-	-	-	216.9	-	216.9				
	Pigeonpea	-	127.0	-	-	-	127.0				
	Pearlmillet	-	93.3	-	-	-	93.3				
	Maize	24.0	-	6.4	-	1.1	31.6				
	Chickpea	-	-	-	158.3	-	158.3				

S. No	Horticulture Fruits Crops	Total Area (2008-09) ('000 ha)	Irrigated	Rainfed
1.	Grape (Variety: Thompson Seedless, Sonaka).	6.0	100 % area is irrigated through underground water by dripirrigation	-
2.	Citrus (Acid lime; Kagazi lime)	3.0	Do	-
3.	Pomegranate (Variety: Ganesh, Kesar, Arakta)	1.1	Do	-
4.	Banana (Variety: Rajapuri, Grand naine, dwarf Cavendish)	0.6	Do	-
5.	Mango (Variety: Baneshan, Totapuri, Alphonso)	0.2	0.06 (with protective irrigation)	0.23 (with water conservation methods)

S.No	Horticulture Crops – Vegetables	Total Area (2008-09)	Irrigated	Rainfed
1.	Onion (Variety: Telagi red, Arka Kalyan)	9.983	6.988 (70 %)	2.995 (30%)
2.	Tomato (Hybrids from private companies)	1.729	1.550 (90 %)	0.229 (10 %)
3.	Green Chillies (Variety: G-3 and hybrids from private companies)	1.229	100 % area is under irrigation	-
4.	Brinjal (Variety: Kalpataru)	0.709	Do	-
5.	5. Okra (Variety: Arka anamika)	0.459	Do	-
S. No	Medicinal and Aromatic crops	Total Area (2008-09)	Irrigated	Rainfed
1	Coleus forkslli	0.001	100 % area is under irrigation	
2	Others	0.070	-	
S. No	Spices and Plantation crops	Total Area (2008-09)	Irrigated	Rainfed
	Dry Chillies (Variety: Pusa Jwala)	0.972.	100 % area under irrigation	-
	Coriander (Variety: DWD -3 and local cultivars)	0.731	0.150	0.581
	Garlic (Variety: Rajahalli gadde)	0.643	100 % area under irrigation	
	Coconut (Arasikere tall)	0.342	100 % area under irrigation	
	Tamarind (DTS-1, Pratisthan and local cultivars)	0.303		100 % area under rainfe condition
S. No	Flowers	Total Area (2008-09)	Irrigated	Rainfed
1.	Marigold (Variety: Tall)	0.224	0.124	0.100
2.	Chrysanthemum (Variety: Raja, Kurnool)	0.089	100 % area under irrigation	
3.	Jasmine (Variety: J. sambac, J. grandifloram)	0.088	0.050	0.038 (with protectiv irrigation

1.8	Livestock		Male ('000)		Female ('000)		Total ('000)
	Non descriptive Cattle (local l	ow yielding)	148.8	129.5		278.4	
	Crossbred cattle		182	1.0	1.0 168.2		
	Non descriptive Buffaloes (lo	cal low yielding)	23.2	168.2			
	Graded Buffaloes						
	Goat					452.3	
	Sheep					335.9	
	Others (Pig + Dogs + Rabbit)					28.46	
	Commercial dairy farms (Num	nber)					
1.9	Poultry		No. of farms	No. of farms Total No.			•)
	Commercial				346372		
	Backyard						
1.10	Fisheries (Data source: Chief	Planning Officer)					
	A. Capture -NA						
	i) Marine (Data Source: Fisheries Department)	No. of fisherme	en Bo	oats	is Nets		Storage facilities (Ice plants etc.)
	Fishenes Department)		Mechanized	Non- mechanized	Mechanized (Trawl nets, Gill nets)	Non-mechanized (Shore Seines, Stake & trap nets)	plants etc.)
	ii) Inland (Data Source:	No. Farm	er owned ponds	No. of F	Reservoirs	No. of	village tanks
	Fisheries Department)	6		2		2	
	B. Culture	I					
		W	vater Spread Area (ha)		Yield (t/ha)	Prod	luction ('000 tons)

i) Brackish water (Data Source: MPEDA/ Fisheries Department)	NA		
ii) Fresh water (Data Source: Fisheries Department)	5.7	0.65	3.70
Others			

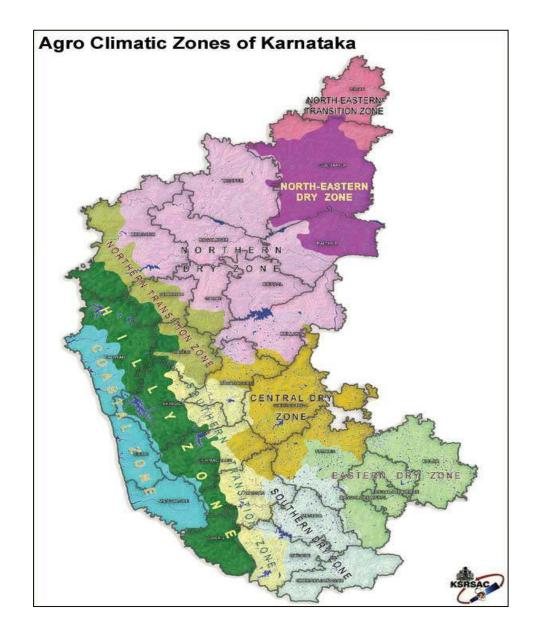
1.11	Production and	Kharif		Rabi		Summer		Total	
	Productivity of major crops	Production ('000 t)	Productivity (kg/ha)						
	Sunflower	7.1	400	8.2	200	0.4	700.	15.8	266
	Pearlmillet	-	-	11.9	600	-	-	11.9	600
	Pigeonpea	9.6	201	-	-	-	-	9.6	201
	Maize	25.9	2600	4.9	2750	1.1	2550	31.9	2623
	Rabi Sorghum	-	-	37.8	700	-	-	37.8	700
	Chickpea	-	-	21.1	650	-	-	21.1	650

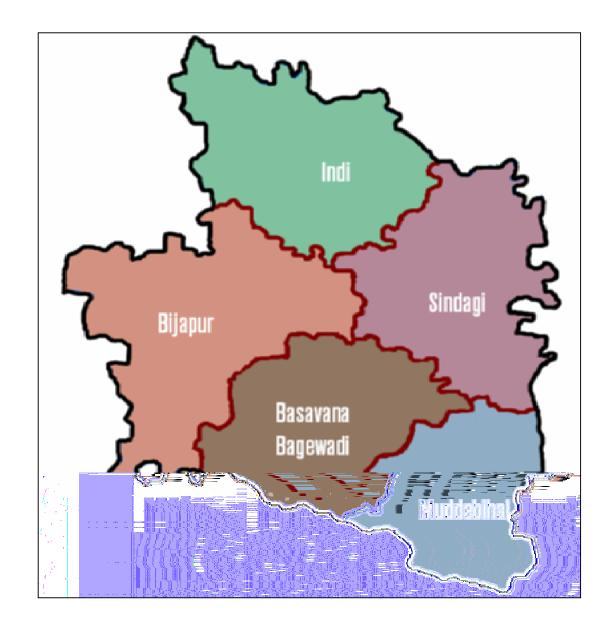
1.11 Production and Productivity of major crops (Average of last 3 years i.e. 2006, 07, 08)

1.12	Sowing window for 5 major crops (start & end of sowing period)	Sunflower	Pearl millet	Pigeonpea	Maize	Sorghum	Chickpea
	Kharif- Rainfed	1 st week of June to 3 rd week of August	1 st week of June to 2 nd week of July	1 st week of June to 4 th week of July	1 st week of June to 4 th week of July	-	-
	Kharif-Irrigated	-	-	-	1 st week of June to 4 th week of July	-	-
	Rabi- Rainfed	1 st week to 4 th week of September	-	-		2 nd week of September to 2 nd week of October	1 st week of October to – 4 th week of November
	Rabi-Irrigated	1 st week of December to 4 th week of January	-	-	1 st week of January to 4 th week of February	-	1 st week of October to – 4 th week of November

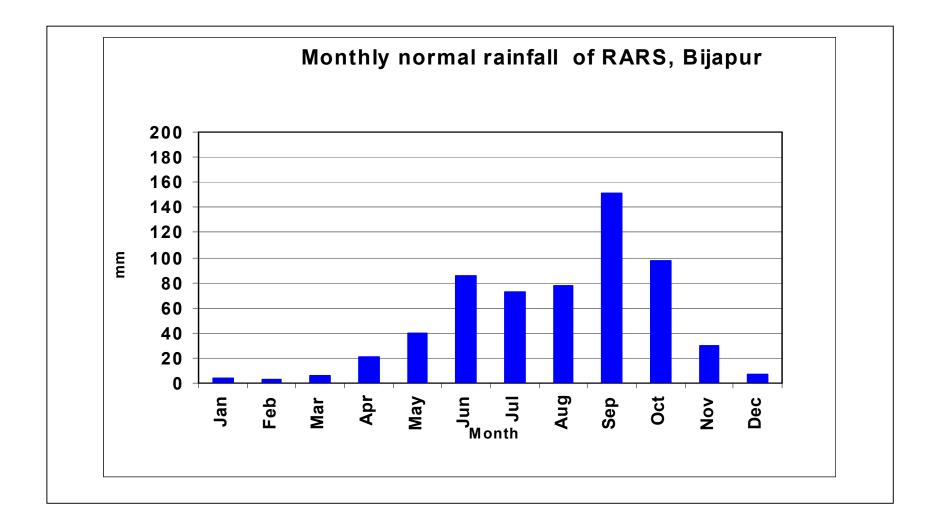
1.13	What is the major contingency the district is prone to? (Tick	Regular	Occasional	None
	mark)*			
	Drought			
	Flood			
	Cyclone			
	Hail storm			\checkmark
	Heat wave			\checkmark
	Cold wave			\checkmark
	Frost			\checkmark
	Sea water inundation			
	Pests and diseases (specify)			

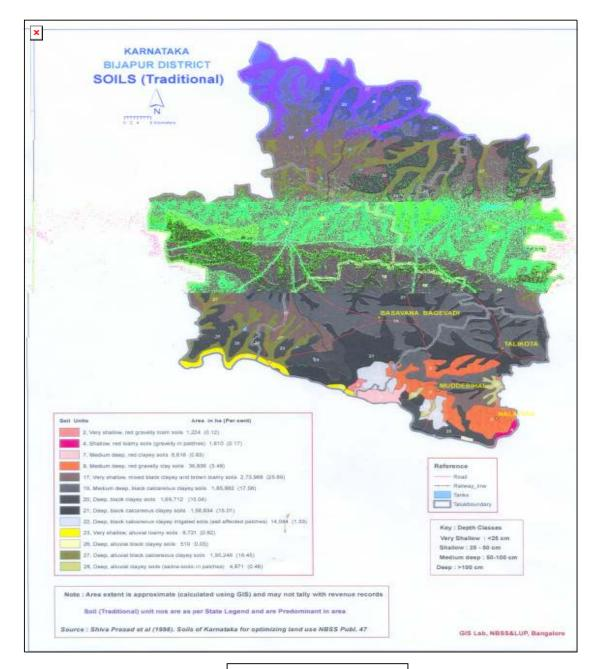
	Include Digital	Location map of district with in State as Annexure I	Enclosed: Yes
1.14	maps of the district	Mean annual rainfall as Annexure 2	Enclosed: Yes
	for	Soil map as Annexure 3	Enclosed: Yes





Bijapur district map





Source : NBSS & LUP

2.0 Strategies for weather related contingencies2.1 Drought2.1.1 Rainfed situation

Delay by 2 weeks (June 4th week)

Condition			Suggested (Contingency measu	ires
Delayed onset	Major Farming situation ^a	Normal Crop/cropping system	Change in crop/ cropping system ^c	Agronomic measures ^d	Remarks on Implementati on ^e
Doloy by 2	Shallow black and red soils (<i>Kharif</i>	Sunflower	No change	-	-
Delay by 2 weeks (June	ne cropping area)	Pearlmillet	No change	-	-
4 th week)		Pigeonpea	No change	-	-
+ weeky		Pearl millet + Pigeonpea (2:1)	No change	-	-
Kharif sowing : I FN of July		Ground nut + Pigeonpea (4:2)	Groundnut – spreading (S- 230, Mardur local) + Pigeonpea	-	-
111 of July		Groundnut - bunch)	No change	-	-
		Other crops: Castor Sesame, Setaria	No change	-	-

Deep black soils (Rabi cropping areas)		+ Safflower (4:2) - Chickpea (2:1)	No change		In situ SWC measures in fallow: ridges and furrows, Tied ridges, Compartmental, bunding to conserve the rain water during kharif for regular sowing of <i>Rabi</i> crops as above	Linkage with NREGA for SWC measures; Schemes for Ridger, bund former, MB plough
Medium deep black soils (both kharif and rabi cropping	<i>Kharif</i> Green gram	<i>Rabi</i> Rabi sorghum /	<i>Kharif</i> Fallow	<i>Rabi</i> No Change	-	
areas)	Groundnut- bunchy	Safflower Sunflower	Groundnut - spreading (S- 230, Mardur local)	No change	-	
	Pigeonpea	-	No change	-	-	
Marginal/ denuded shallow soils	Horsegram, Mothbean, Pearl millet + Horsegram / Mothbean / Natural pasture	-	No change	-	-	

Delay by 4 weeks (July 2nd Week)

Condition			Suggested C	Contingency measures	
Delayed onset	Major Farming situation	Normal Crop/cropping system	Change in crop/ cropping system ^c	Agronomic measures	Remarks on Implementati on
	Shallow black and	Sunflower	No change	-	-
Delay by 4 weeks (July 2 nd week) Kharif sowing :	red soils (<i>Kharif</i> cropping area)	Pearl millet	No change	Seed hardening (soaking in water for 8-10 hrs before sowing) wider row spacing (120-135 cms)	-
II Fortnight of July		Pigeonpea	No change	Higher seed rate (20% more i.e. 3 kg more) than normal 15 kg/ha	-
		Pearl millet + Pigeonpea (2:1)	No change	-	-
		Ground nut + Pigeonpea (4:2)	Groundnut - spreading (S- 230, Mardur local) + Pigeonpea (4:2)	-	-
		Groundnut - Bunchy	Groundnut - spreading (S- 230, Mardur local)	-	-
		Castor, Sesame, Setaria	No change	-	-

Deep black soils (Rabi cropping areas)	Rabi sorghum Others: Cotton	Safflower ckpea + Safflower + Chickpea (2:1) ., Horsegram	No change		In situ SWC measures in fallow: opening up of ridges and furrows at 45 and 90 cm apart and across the slope 45-50 days prior (July 2 nd fortnight) to sowing of rabi sorghum, Tied ridges to conserve the rain water during kharif for regular sowing of <i>Rabi</i> crops Compartmental, bunding in medium and deep black soils at 4.5 x 4.5 m and 3 x 3 m on lands having 2-3% slope; ridges and furrows/Tied ridges to conserve the rain water during kharif for regular sowing of <i>Rabi</i> crops	
Medium deep black soils (both kharif	Kharif	Rabi	Kharif	Rabi	-	
and rabi cropping areas)	Green gram	Rabi sorghum Safflower	Fallow	No Change		

	Groundnut	Sunflower	Fallow	No change	-	
	Pigeonpea	-	No change	-	-	
Marginal/ denuded shallow soils	Horsegram	-	No change	-	-	Supply of good quality seed of Horsegram and Mothbean
	Mothbean	-	No change	-	-	
	Pearl millet + Horsegram / mothbean		Hosegram (GPM-6 / Mothbean (BMB-40)			

Delay by 6 weeks (July 4th Week)

Condition			Suggested C	ontingency measures	
Delayed onset	Major Farming situation ^a	Normal Crop/cropping system ^b	Change in crop/ cropping system ^c	Agronomic measures ^d	Remarks on Implementati on ^e
	Shallow black and	Sunflower	No change	-	-
Delay by 6 weeks (July 4 th Week) Kharif sowing :	red soils (<i>Kharif</i> cropping area)	Pearl millet	No change	Seed hardening (soaking in water for 8-10 hrs before sowing) wider row spacing (120-135 cms)	-
I Fortnight of August		Pigeonpea	No change	Higher seed rate (20% more i.e. 5 kg more) than normal 25 kg/ha	-
		Pearl millet + Pigeonpea (2:1)	No change	-	-
	(Ground nut – bunchy + Pigeonpea (4:2)	Pigeonpea (ICPL-87, Maruti, TS 3 R) / Sunflower (KBSH-53,KBSH-1)	Seed hardening, Higher seed rate by 20% more, wider row spacing	-
		Groundnut - bunch	Sunflower (KBSH- 53,KBSH-1)	Wider row spacing (120-135 cms)	-
		Castor Sesame, Setaria	Horse gram (GPM-6), Mothbean (BMB-40)	-	-

Deep black soils (Rabi cropping areas)	Kharif - Fallow During Rabi - Rabi sorghum Safflower Sunflower Chickpea + Sa Rabi sorghum - Cotton , Horses	fflower (4:2) + Chickpea (2:1)	No change		In situ SWC measures in fallow: ridges and furrows, Tied ridges, Compartmental, bunding to conserve the rain water during kharif for regular sowing of <i>Rabi</i> crops as above	Linkage with NREGA for SWC measures; Schemes for Ridger, bund former, MB plough
 Medium deep black	Kharif	Rabi	Kharif	Rabi		
soils (both kharif and rabi cropping areas)	Green gram	Rabi sorghum Safflower	Fallow	No Change	In situ SWC conservation measures for rabi cropping	
	Groundnut	Sunflower	Fallow	No change	-Do-	
	Pigeonpea	-	No change	-	-	
Marginal/ denuded shallow soils	Horsegram	-	No change	-	-	Supply of good quality seed of Horsegram and Mothbean
	Mothbean	-	No change	-	-	
	Pearl millet + Horsegram / mothbean		Hosegram (GPM-6) / Mothbean (BMB-40)			

Delay by 8 weeks (August 2nd Week)

Condition			Suggested C	Contingency measures	
Delayed onset	Major Farming situation ^a	Normal Crop/cropping system ^b	Change in crop/ cropping system ^c	Agronomic measures ^d	Remarks on Implementati on ^e
Delay by 8 weeks (August 2 nd Week)	Shallow black and red soils (<i>Kharif</i> cropping area)	Sunflower	No change	-	Supply of Horsegram (25 kg/ha and Setaria varieties (4 kg/ha)
Kharif sowing : II Fortnight of August		Pearlmillet	Horsegram (GPM-6)-/ Setaria (RS-118, HMT 100-1)	Seed hardening (soaking in water for 8-10 hrs before sowing) wider row spacing (120-135 cms)	-
		Pigeonpea	-Do-	Higher seed rate (20% more i.e. 5 kg more than normal) 15 kg/ha	-
		Pearl millet + Pigeonpea (2:1)	-Do-	-	-
		Ground nut – bunchy + Pigeonpea (4:2)	-Do-	Seed hardening, Higher seed rate by 20% more, wider row spacing	-
		Groundnut – bunchy	-Do-	Wider row spacing (120-135 cms)	-

	Castor, Sesan	ne, Setaria	-Do-		-	-
Deep black soils (Rabi cropping areas)	Kharif - Fallov During Rabi - Rabi sorghum Safflower Sunflower) Chickpea + S Rabi sorghum Cotton, Horse	afflower (4:2) + Chickpea (2:1)	No Change		In situ SWC measures in fallow: ridges and furrows, Tied ridges, Compartmental, bunding to conserve the rain water during kharif for regular sowing of <i>Rabi</i> crops as above	Linkage with NREGA for SWC measures; Schemes for Ridger, bund former, MB plough
 Medium deep black	Kharif	Rabi	Kharif	Rabi		
soils (both kharif and rabi cropping areas)	Green gram	Rabi sorghum / Safflower	Fallow	No Change	In situ SWC conservation measures for rabi cropping	
	Groundnut	Sunflower	Fallow	No change	-Do-	
	Pigeonpea	-	Fallow	Sorghum (M 35-1) + Chickpea(A -1, JG- 11)	-	
 Marginal/ denuded shallow soils	Horsegram	-	No change	-	-	Supply of good quality seed of Horsegram
	Mothbean	-	Horsegram (GPM-6)	-	-	

Pearl millet + Horsegram / mothbean	-Do-		
Natural pasture	TBO based silvipasture systems like Pongamia+A njan grass/Stylosa nthus	-	Supply of appropriate seed material
Setaria	No change		

Condition			Suggested Contingency measures			
	Major Farming situation ^a	Normal Crop/cropping system ^b	Crop management	Soil nutrient & moisture conservation measues ^d	Remarks on Implementati on ^e	
Normal onset followed by 15-20 days	Shallow black and red soils (<i>Kharif</i> cropping area)	Sunflower	Thinning (30-35% of the population)	Opening of conservation furrows at an interval of 15-20 m	-	
dry spell after sowing		Pearl millet	Thinning (30-35% of the population)	-Do-	-	
leading to poor		Pigeonpea	Thinning (30-35% of the population)	-Do-	-	
germination/ crop stand		Pearl millet + Pigeonpea (2:1)	Thinning (30-35% of the population)	-Do-	-	
etc.		Ground nut – bunchy + Pigeonpea (4:2)	Thinning (30-35% of the population)	-Do-	-	
		Groundnut – bunchy	-	-Do-	-	
		Castor, Sesame, Setaria	-	-Do-	-	
	Deep black soils (Rabi cropping areas)	Kharif - Fallow During Rabi - Rabi sorghum , Safflower , Sunflower , Cotton , Horsegram , Chickpea + Safflower (4:2), Rabi sorghum + Chickpea (2:1)	-	Compartmental bunding, Ridge and Furrows, Tied ridges to conserve rainwater during kharif for regular sowing of rabi crops		
	Medium deep black soils (both kharif	Greengram – Rabi Sorghum /Safflower	-	Opening of conservation		

and rabi cropping areas)			furrows at an interval of 15-20 m
	Groundnut – Sunflower	-	-Do-
	Pigeonpea	Intercultivation	-Do-
Marginal/ denuded shallow soils	Horsegram	-	-Do-
	Mothbean	-	-Do-
	Pearl millet + Horsegram / mothbean	-	-Do-

			Suggested Contingency measures			
Condition	Major Farming situation ^a	Normal Crop/cropping system ^b	Crop management	Soil nutrient & moisture conservation measues ^d	Remarks on Implementati on ^e	
Mid season drought (long dry spell,	Shallow black and red soils (<i>Kharif</i> cropping area)	Sunflower	Repeated intercultivation and weeding	Opening of conservation furrows at an interval of 15-20 m	-	
consecutive 2 weeks rainless (>2.5		Pearl millet	Repeated intercultivation an removal of every third row	-Do-	-	
mm) period)		Pigeonpea	Repeated intercultivation and weeding	-Do-	-	
At vegetative stage		Pearl millet + Pigeonpea (2:1)	-Do-	-Do-	-	
		Ground nut – bunchy + Pigeonpea (4:2)	-Do-	-Do-	-	
		Groundnut – bunchy	-Do-	-Do-	-	
		Other crops: Castor, Sesame, Setaria	-Do-	-Do-	-	
	Deep black soils (Rabi cropping areas)	Kharif - Fallow During Rabi - Rabi sorghum , Safflower , Sunflower , Cotton , Horsegram Chickpea) + Safflower (4:2), Rabi sorghum + Chickpea (2:1)	-	Compartmental bunding, Ridge and Furrows, Tied ridges to conserve rainwater during kharif for regular sowing of rabi crops		
	Medium deep black soils (both kharif	Green gram -abi Sorghum /Safflower	-	Opening of conservation		

and rabi cropping areas)			furrows at an interval of 15-20 m
	Groundnut – Sunflower	-	-Do-
	Pigeonpea	Intercultivation	-Do-
Marginal/ denuded shallow soils	Horsegram	-	-Do-
	Mothbean	-	-Do-
	Pearl millet + Horsegram / mothbean	-	-Do-
	Natural pasture	-	-Do-
	Setaria	-	-Do-

			Suggested (Contingency measures	5
Condition	Major Farming situation ^a	Normal ropping system ^b	Crop management	Soil nutrient & moisture conservation measues ^d	Remarks on Implementati on ^e
Mid season drought (Long dry	Shallow black and red soils (<i>Kharif</i> cropping area)	Sunflower	Repeated intercultivation and weeding	Spray anti- transparent Kaolin@ 5%	-
spell) at flowering/		Pearl millet	Harvest for fodder purpose and allow for ratooning	-	-
fruiting stage)		Pigeonpea	Repeated intercultivation and weeding	-	-
		Pearl millet + Pigeonpea (2:1)	Harvest Pearl millet for fodder; Repeated intercultivation in pigeonpea	-	-

	Ground nut – bunchy + Pigeonpea (4:2) Groundnut – bunchy	Harvest groundnut for fodder purpose, Repeated intercultivation in pigeonpea Harvest for fodder purpose	-	-
Deep black soils (Rabi cropping areas)	Castor , Sesame, Setaria Kharif - Fallow During Rabi - Rabi sorghum , Safflower , Sunflower, Cotton , Horsegram chckpea + Safflower (4:2), Rabi sorghum + Chickpea (2:1)	-Do- -	- Compartmental bunding, Ridge and Furrows, Tied ridges to conserve rainwater during kharif for regular sowing of rabi crops	-
Medium deep black soils (both kharif and rabi cropping areas)	Greengram -Rabi Sorghum / Safflower	Incorporate greengram in soil	Opening of conservation furrows at an interval of 15-20 m	
	Groundnut – Sunflower	-	-Do-	
	Pigeonpea	Intercultivation	-Do-	
Marginal/ denuded shallow soils	Horsegram	Harvest and use as fodder	-Do-	
	Mothbean	-Do-	-Do-	
	Pearl millet + Horsegram / mothbean	-Do-	-Do-	
	Setaria	-Do-		
	TBO based silvipasture systems like Pongamia+Anjan grass/Stylosanthus	Mulching for TBOs with available farm waste	-Do-	

Condition			Suggested Contingency measures			
	Major Farming situation ^a	Normal opping system ^b	Crop management	Soil nutrient & moisture conservation measues ^d	Remarks on Implementati on ^e	
Terminal drought	Shallow black and red soils (<i>Kharif</i> cropping area)	Sunflower	-	Spray anti- transparent Kaolin@ 5%	-	
		Pearl millet	-	-	-	
		Pigeonpea (ICPL-87, Maruti, TS 3 R)	-	-	-	
		Pearl millet + Pigeonpea (2:1)	-	-	-	
		Ground nut – bunchy + Pigeonpea (4:2)	-	-	-	
		Groundnut – bunchy	-		-	
		Castor , Sesame , Setaria	-	-	-	
Deep black soils (Rabi cropping areas) Dur , Su Chio		Kharif - Fallow During Rabi - Rabi sorghum , Safflower , Sunflower , Cotton , Horsegram Chickpea ,Safflower (4:2), Rabi sorghum + Chickpea (2:1)	-	Compartmental bunding, Ridge and Furrows, Tied ridges to conserve rainwater during kharif for regular sowing of rabi crops		
	Medium deep black soils (both kharif and rabi cropping areas)	Green gram - ri Sorghum / Safflower	Harvest greengram	-		
		Groundnut – Sunflower	-	-		

	Pigeonpea	Intercultivation and weeding	-	
Marginal/ denuded shallow soils	Horsegram	Harvest and use as fodder	-	
	Mothbean	-Do-	-	
	Pearl millet + Horsegram / mothbean	-Do-	-	
	Setaria	-Do-	-	
	TBO based silvipasture systems like Pongamia+Anjan grass/Stylosanthus	Mulching for TBOs with available farm waste, Harvest and use of fodder	-	

2.1.2 Irrigated situation

				Suggested contingency measure				
Condition	Major Farming situation ^a	Normal Crop/cropping system ^b		Change in crop/ cropping system ^c		Agronomic measures ^d	Remarks on Implement ation	
		Kharif	Rabi	Kharif	Rabi			
		Maize	Chickpea (N han as	N. alamaa	Alternate furrow		
		Maize	Groundnut	No change	No change	irrigation during kharif		
		Sunflower	Maize			Inigation during khann		
Delayed/ limited release of water in canals due to low rainfall	Cropping with canal irrigation both in black soils and red soils	Ground nut	Wheat / Chickpea	Sunflower	Groundnut (TMV-2, S- 230, Mardur local)/ chickpea (A- 1, ICCV-10, GVS-964, ICCV- 2)/wheat (HD- 2189, DWR- 16, DWR-39, DWR-162)	Broad bed and furrow irrigation during kharif		
		Bt cotton	-		-	Transplant 25-30 days		
		Pigeonpea	-	No change	-	aged seedlings. Alternatively alternate furrow irrigation		

		Sugarcane	-	-	Sugarcane (COC-671, CO-86032, CO-94012)	Alternate furrow irrigation during kharif, Trash mulching
		Maize	Chickpea	_	No Change	
Non release of water in canals under delayed onset of monsoon in	water in canals under delayed onset of monsoon in water in canals both in black soils and red soils	Ground nut Sunflower	Wheat / Chickpea Maize	Fallow/ No change of crops except Groundnut and Pigeonpea	Groundnut (TMV-2, S- 230, Mardur local)/ chickpea (A- 1, ICCV-10, GVS-964, ICCV- 2)//wheat (HD-2189, DWR-16, DWR-39, DWR-162) No change	If left fallow , compartment bunding/ridges and furrows/Tied ridges to conserve the rain water during kharif for regular sowing of <i>Rabi</i> crops.
catchment		Maize	Groundnut		Groundnut (TMV-2, S- 230, Mardur local)/ wheat	
		Bt cotton	-	No change	-	Alternate furrow irrigation
		Pigeonpea	-		-	Transplant 25-30 days aged seedlings
		Sugarcane	-	-	Sugarcane (COC-671, CO-86032, CO-94012)	Alternate furrow irrigation during kharif, Trash mulching
Lack of inflows	Cropping	Kharif	Rabi	Kharif	Rabi	

into tanks due	with tank bed	Maize	Chickpea	Fallow	No Change	
to insufficient /delayed onset of monsoon	/bore-wel irrigation both in black and red soils	Ground nut	Wheat / chickpea	Fallow	Groundnut (TMV-2, S- 230, Mardur local)/ chickpea (A- 1, ICCV-10, GVS-964, ICCV- 2)/wheat (HD-2189, DWR-16, DWR-39,	
		Sunflower	Maize	Fallow	No change	
		Maize	Groundnut	Fallow	Groundnut (TMV-2, S- 230, Mardur local)/wheat	
		Bt cotton	-	No change	-	Alternate furrow irrigation
		Pigeonpea	-		-	Transplant 25-30 days aged seedlings.
		Sugarcane	-	-	Sugarcane (COC-671, CO-86032, CO-94012)	Alternate furrow irrigation during kharif, Trash mulching
Insufficient	Cropping	Sunflower	Maize	No change	No change	
groundwater recharge due to low rainfall	with bore- well / Open well	Maize	Groundnut	Sunflower	Groundnut (TMV-2, S- 230, Mardur local)/ wheat	Alternate furrow irrigation during kharif
	irrigation	Maize	Chickpea		No Change	

	both in black and red soils or any other sources	Ground nut	Wheat/ chickpea	No change	Groundnut (TMV-2, S- 230, Mardur local)/ chickpea (A- 1, ICCV-10, GVS-964, ICCV- 2)/wheat (HD-2189, DWR-16, DWR-39, DWR-162)	
		Bt cotton	-	Desi cotton	-	Protective irrigation
		Pigeonpea	-	No change	-	
		Sugarcane	-	-	Sugarcane (COC-671, CO-86032, CO-94012)	Alternate furrow irrigation during kharif. Trash mulching

2.2 Unusual rains (untimely, unseasonal etc) (for both rainfed and irrigated situations) and Heavyy rainfall with high speed winds in a short span²

Condition	Suggested contingency measure						
Continuous high rainfall in a short span leading to water logging	Vegetative stage ^k	Flowering stage ¹	Crop maturity stage ^m	Post harvest ⁿ			
Sunflower		Drain out excess water,	Drain out excess water, Harvesting and drying of earheads				
Sorghum		Earthing up	Drain out excess water, Tying up of lodged plants drying of earheads and Harvesting	Proper drying and storage of grains			
Chickpea	Drain out excess water,		Drain out excess water, Harvesting and drying of plants				
Pearl millet	Weeding and top dressing with urea	Drain out excess water	Drain out excess water, Tying up of lodged plants, drying of earheads and harvesting				
Maize		Drain out excess water, Earthing up	Drain out excess water, Harvesting and drying of cobs				
Pigeonpea		Drain out excess water; Spraying with NAA @ 25 ppm	Drain out excess water, Harvesting and drying of plants				
Horticulture Fruit crops							
	Providing drainage trench (1.5 cu. ft) across the slope	Providing drainage trench (1.5 cu. ft) across the slope and application of	Providing drainage trench (1.5 cu. ft) across the slope	Treatment of 0.1 % carbendizime to the bunches to			
Grapes		10 ppm NAA spray		protect from diseases			
Citrus	-do-	-do-	-do-	Storing in Cold storage			

Pomegranate	-do-	-do-	-do-	Storing in Cold storage
Banana	-do-	Providing drainage trench (1.5 cu. ft) across the slope	-do-	-
Mango	-do-	-do-	-do-	-
Vegetable crops				
Onion	Providing drainage trench (1.5 cu. ft) across the slope	Providing drainage trench (1.5 cu. ft) across the slope	2000 ppm of MH spray 15 days before the harvest to control sprouting in storage	
Tomato	-do-	Application of 10 ppm NAA spray	-	-
Green Chillies	-do-	Application of 10 ppm NAA spray	-	-
Brinjal	-do-	Application of 10 ppm NAA spray	-	-
Okra	-do-	Application of 10 ppm NAA spray	-	-
Spice and Plantation Crops		·		
Dry Chillies	Providing drainage trench (1.5 cu. ft) across the slope	Application of 10 ppm NAA spray	_	-
Coriander	-do-	Providing drainage trench (1.5 cu. ft) across the slope	-	-
Garlic	-do-	-do-	-	

Coconut	-do-	-do-		_	_
Tamarind	-do-	-do-		-	-
Flowers					
Marigold	Providing drainage	Providing drainage			
	trench (1.5 cu. ft)	trench (1.5 cu. ft)			
	across the slope	across the slope			
Chrysanthemum	-do-	-do-			
Jasmine	-do-	-do-			
Outbreak of pests and diseases due to unseasonal rains	The control measures may be taken up as per package of practices				
Sunflower	Control measures for Cont measures for Bihar hairy caterpillar and Necrosis disease	rol Control measures for E borer	Earhead	-	-
Sorghum		Control measures for F	Rust	Control measures for Grain molds	-
Chickpea	Control measures for Wilt	Control measures for F borer	Pod	Control measures for Pod borer	-
Pearl millet	-	Control measures for H	Ergot	-	-
Maize	Control measures for Leaf blight	-		-	-
Pigeonpea	Control measures for Blight	nt Control measures for F borer and Sterility mos		Control measures for Pod borer	-

2.3 Floods

Condition	Suggested contingency measure ^o			
Transient water logging/ partial inundation ¹	Seedling / nursery stage	Vegetative stage	Reproductive stage	At harvest
Sunflower	Drain out excess water, Gap filling and drenching with fungicides		Drain out excess water, Earthing up	Drain out excess water, Harvesting and drying of earheads
Sorghum	Drain out excess water, Gap filling	Drain out excess water, Weeding and top dressing with urea	Do	Drain out excess water, Tying up of lodged plants, drying of earheads and Harvesting
Chickpea	Drain out excess water, Gap filling and drenching with fungicides		Do	Drain out excess water, Harvesting and drying of plants
Pearl millet	Drain out excess water		Do	Drain out excess water, Tying up of lodged plants, drying of earheads and Harvesting
Maize	Drain out excess water, Gap filling		Drain out excess water, Earthing up	Drain out excess water, Harvesting and drying of cobs
Pigeonpea	Drain out excess water, Gap filling and drenching with fungicides	-	Drain out excess water, Spraying with NAA@ 25 ppm	Drain out excess water, Harvesting and drying of plants
Continuous submerg	ence for more than 2 days ²			
Sunflower	Drain out excess water, Resowing with seed treatment in case of more than 50% mortality; otherwise gap filling and drenching with fungicides	Drain out excess water, Weeding and top dressing with urea; Replacing mortalilty with sorghum	Drain out excess water, Earthing up; Spray borax (0.5%) to the earhead	Drain out excess water, Harvesting and drying of earheads

		(K)/chickpea (R)		
Sorghum	Drain out excess water, Gap filling ; Resowing chickpea with seed treatment in case of more than 50% mortality	Drain out excess water, Weeding and top dressing with urea	Drain out excess water, Tying up of lodged plants	Drain out excess water, Tying up of lodged plants drying of earheads and Harvesting
Chickpea	Drain out excess water, Gap filling and drenching with fungicides; Resowing wheat in case of more than 50% mortality	Drain out excess water, Weeding and top dressing with urea; Nipping of terminal bud	Drain out excess water, Spraying with NAA@ 25 ppm	Drain out excess water, Harvesting and drying of plants
Pearl millet	Drain out excess water	Drain out excess	Drain out excess water; Tying up of lodged plants	Drain out excess water, Tying up of lodged plants drying of earheads and Harvesting
Maize	Drain out excess water, Gap filling	water, Weeding and top dressing with urea	Drain out excess water, Earthing up; Tying up of lodged plants	Drain out excess water, Harvesting and drying of cobs
Pigeonpea	Drain out excess water, Gap filling and drenching with fungicides		Drain out excess water, Spraying with NAA@ 25 ppm	Drain out excess water, Harvesting and drying of plants
Horticulture Fruit crop		l		
Grapes	Providing drainage trench (1.5 cu. ft) across the slope	Providing drainage trench (1.5 cu. ft) across the slope and application of 10 ppm NAA spray	Providing drainage trench (1.5 cu. ft) across the slope	Treatment of 0.1 % carbendizime to the bunches to protect from diseases
Citrus	-do-	-do-	-do-	Storing in Cold storage

Pomegranate	-do	-do-	-do-	Storing in Cold storage
		Providing drainage trench (1.5 cu. ft) across		
Banana	-do-	the slope	-do-	Storing in Cold storage
Mango	-do-	-do-	-do-	Storing in Cold storage
Vegetable crops				
Onion	Providing drainage trench (1.5 cu. ft) across the slope	Providing drainage trench (1.5 cu. ft) across the slope	2000 ppm of MH spray 15 days before the harvest to control sprouting in storage	Store in well ventilated structure
Tomato	-do-	Application of 10 ppm NAA spray	-	-
Green Chillies	-do-	Do	-	-
Brinjal	-do-	Do	-	-
Okra	-do-	Do	-	-
Spice and Plantation	Crops			
Dry Chillies	Providing drainage trench (1.5 cu. ft) across the slope	Application of 10 ppm NAA spray	-	-
Coriander	-do-	Providing drainage trench (1.5 cu. ft) across the slope	_	_
Garlic	-do-	-do-	-	-
Coconut	-do-	-do-	-	-

Tamarind	-do-	_		
		-do-	-	-
Flowers				
Marigold	Providing drainage trench (1.5 cu. ft) across the slope	Providing drainage trench (1.5 cu. ft) across the slope	-	_
Chrysanthemum	-do-	-do-	-	-
Jasmine	-do-	-do-	-	-

2.4 Extreme events: Heat wave / Cold wave/Frost/ Hailstorm /Cyclone

Extreme event type	Suggested contingency measure ^r				
	Seedling / nursery stage	stage Vegetative stage Reproductive stage At harve		At harvest	
Heat Wave ^p	-NA-	-NA-	-NA-	-NA-	
Cold wave ^q	-NA-	-NA-	-NA-	-NA-	
Frost	-NA-	-NA-	-NA-	-NA-	
Hailstorm	-NA-	-NA-	-NA-	-NA-	
Cyclone	Measures to be adopted as suggested under heavy rains with high speed winds				

2.5 Contingent strategies for Livestock, Poultry & Fisheries

2.5.1 Livestock

	Suggested contingency measures				
	Before the event	During the event	After the event		
Drought					
Feed and Fodder availability	As chronically drought prone district, it should have reserves of the following at any point of the year for mobilization to the needy areas (for feeding 5000 ACU (maintenance ration) for about 1-3 weeks period) Silage:20-50 t Urea molasses mineral bricks (UMMB):50-100 t Hay:100-250 t Concentrates: 20-50 t Minerals and vitamin supplements mixture:1-5 t Available sorghum /pearl millet/maize stover should be properly stored for future use. Encourage silage making with available	 Harvest and use biomass of dried up crops (sorghum /pearl millet/maize) material as fodder. In severe drought, hay should be mixed with silage while feeding high productive livestock Harvest the tree fodder (Neem, Subabul, Acasia, Pipal etc) and unconventional feeds resources available and use as fodder for livestock (LS). Stall fed the LS to reduce the energy requirements of the animals Mild drought: hay should be transported to the drought affected villages Moderate drought: hay, silage and vitamin & minerals mixture should be transported to the drought affected villages Severe drought: UMMB, hay, concentrates and vitamin & mineral mixture should be transported to the drought affected villages. All the hay should be enriched with 2% Urea molasses solution or 1% common salt solution and fed to LS Herd should be split and supplementation (either groundnut haulms or concentrate mixture) should be given only to the 	Encourage progressive farmers to grow fodder crops of sorghum/bajra/maize(UP chari, MP chari, HC-136, HD-2, GAINT BAJRA, L-74, K-677, Ananad/African Tall, Kisan composite, Moti, Manjari, B1-7 on their own lands & supporting them with assisting infrastructures like seeds, money manure. Capacity building to stake holders on drought/flood mitigation in livestock sector Flushing the stock to recoup Replenish the feed and fodder banks Supply of quality seeds of fodder varieties and motivating the farmers to cultivate at least 10% of their land holding for fodder production		

	maize fodder in the villages Top dressing of N in 2-3 split doses @ 20-25 kg N/ha in common property resources (CPRs) like temple lands, panchyat lands or private property resources (PPRs) like waste and degraded lands with the monsoon pattern for higher biomass production Chopping of fodder should be made as mandatory in every village through supply and establishment of good quality chaff cutters. Harvesting and collection of perennial vegetation particularly grasses which grow during monsoon Proper drying, bailing and densification of harvested grass from previous season Creation of permanent fodder, feed and fodder seed banks in all drought prone villages Capacity building and preparedness of the stakeholders and official staff for the unexpected events	highly productive and breeding animals Provision of emergency grazing/feeding (Cow-calf camps or other special arrangements to protect high productive & breeding stock) Motivate the farmers to mix the dry fodder with available kitchen waste or groundnut haulms while feeding Arrangements should be made for mobilization of small ruminants across the villages where no drought exits with subsidized road/rail transportation and temporary shelter provision for the shepherds Unproductive livestock should to be culled during severe drought Create transportation and marketing facilities for the culled and unproductive animals. Supply silage and or hay on subsidized rates to the farmers having high productive stock Subsidized loans should be provided to the livestock keepers	
Heat wave	 i) Plantation of trees like Neem, Pipal, Subabul around the shed ii) Spreading of husk/straw/coconut leaves on the roof of the shed iii) Water sprinklers / foggers in 	Allow the animals preferably early in the morning or late in the evening for grazing during heat waves Feed green fodder/silage / concentrates during day time and roughages / hay during night time in case of heat waves Put on the foggers / sprinkerlers during heat weaves and heaters during cold waves in case of high productive animals	Feed the animals as per routine schedule Allow the animals for grazing (normal timings)

	the animal shed iv) Application of white reflector paint on the roof to reduce thermal radiation effect	In severe cases, vitamin 'C' (5-10ml per litre) and electrolytes (Electral powder @ 20g per litre) should be added in water during severe heat waves.	
Health and Disease manageme nt	List out the endemic diseases (species wise) in the district and store vaccines for those diseases Timely vaccination (as per enclosed vaccination schedule) against all endemic diseases Surveillance and disease monitoring network to be established at Joint Director (Animal Husbandry) office in the district	Constitution of Rapid Action Veterinary Force Performing ring vaccination (8 km radius) in case of any outbreak Restricting movement of livestock in case of any epidemic Rescue of sick and injured animals and their treatment Rescue of sick and injured animals and their treatment	Conducting mass animal health camps Conducting fertility camps Mass deworming camps
Insurance	Encouraging insurance of livestock	Listing out the details of the dead animals	Submission for insurance claim and availing insurance benefit Purchase of new productive animals
Drinking water	Identification of water resources Rain water harvesting and create water bodies / watering points (when water is scarce use only as drinking water for animals)	Restrict wallowing of animals in water bodies/resources	Bleach (0.1%) drinking water / water sources Provide clean drinking water

Vaccination programme for cattle and buffalo:

Disease	Age and season at vaccination
Anthrax	In endemic areas only, Feb to May
Haemorrhagic septicaemia (HS)	May to June
Black quarter (BQ)	May to June
Foot and mouth disease (FMD)	July/August and November/December

Vaccination schedule in small ruminants (Sheep & Goat)

Disease	Season
Foot and mouth disease (FMD)	Preferably in winter / autumn
Peste des Petits Ruminants (PPR)	Preferably in January
Black quarter (BQ)	May / June
Enterotoxaemia (ET)	May
Haemorrhagic septicaemia (HS)	March / June
Sheep pox (SP)	November

2.5.2 Poultry

	Suggested contingency measures		
	Before the event ^a	During the event	After the event
Drought			
Shortage of feed ingredients	Storing of house hold grain like maize, broken rice, bajra etc, in to use as feed in case of severe drought	Supplementation only for productive birds with house hold grain Supplementation of shell grit (calcium) for laying birds Culling of weak birds	Supplementation to all survived birds
Drinking water		Use water sanitizers or offer cool drinking water	
Health and disease management	Culling of sick birds.DewormingandvaccinationagainstRDand fowl pox	Mixing of Vit. A,D,E, K and B-complex including vit C in drinking water (5ml in one litre water)	Hygiene and sanitation of poultry house Disposal of dead birds by burning / burying with lime powder in pit
Heat wave			
Shelter/environment management	Provision of proper shelter with good ventilation	In severe cases, foggers/water sprinklers/wetting of hanged gunny bags should be arranged Don't allow for scavenging during mid day	Routine practices are followed

Health and disease management	Deworming vaccination against and fowl pox	and RD	Supplementation of house hold grain Provide cool and clean drinking water with electrolytes and vit. C (5-10 ml per litre) In hot summer, add anti-stress probiotics in drinking water or feed (Reestobal etc., 10-20ml per litre)	Routine practices are followed
----------------------------------	--------------------------------------------------	-----------	------------------------------------------------------------------------------------------------------------------------------------------------------------------------------------------------------------------------------------------------------------	--------------------------------

	Suggested contingency measures		
	Before the event	During the event	After the event
1) Drought			
A. Capture			
Marine	NA	NA	NA
Inland			
(i) Shallow water depth due to	Observe water level. Advice fishermen to harvest as much as possible fish live stock	Harvest the complete fish live stock	Report the loss to Revenue & Fisheries Dept.
insufficient rain/inflow			
(ii) Changes in water quality	Observe water quality like dis- solved Oxygen & pH	Report the matter to Revenue & Fisheries Dept.	
(iii) Any other	To explore the possibility of shifting the live stock to other water resources		
B. Aquaculture			
(i) Shallow water in ponds due to	Observe water level.	Addition of water, lime for	

insufficient rain/inflow	Advice for fishermen to harvest maxi-mum fish live stock.	tackling salt load	
(ii) Impact of salt load build up in		Report the matter to	Report the loss to Revenue &
ponds/change in water quality		Revenue & Fisheries Dept.	Fisheries Dept.
(iii) Any other			
2) Floods			
A. Capture			
Marine	 Helpt the district administration in providing Savi monsoon and boat Prior wawrning is given for fishrmen as per advice of Meteorological Dept. 		

 (i) Average compension paid due to loss of fishermen life (ii) Avg no.of boats/nets/damaged (iii)_ Avg no.of boats damaged 	Help the district administration in providing the necessary help concerned with Revenue Dept.authorities.		
----------------------------------------------------------------------------------------------------------------------------------------------------------------------	-----------------------------------------------------------------------------------------------------------------------	--	--

Inland			
(i) Average compension paid due to loss of human life(ii) No.of boats/nets/damaged	Revenue authorities pay the compension to boats / nets / houses / fish live stock damaged	Addition of water, lime for tackling salt load	Report the loss to Revenue & Fisheries Dept.
(iii) No.of houses damaged (iv) Loss of stock	_	Report the matter to Revenue & Fisheries Dept.	
(v) Changes in water quality			
(vi) Health and diseases	should be reported to Revenue Dept.authorities.		
B. Aquaculture			
(i) Inundation with flood water	Monitor the floods and		
(ii) Water continuation and changes in water quality	harvest maximum fish live stock before floods.		
(iii) Health and Diseases	Report the loss to		
(iv) Loss of stock and inputs (ffed, chemicals etc.)	 Revenue and Fisheries Dept. authorities. 		
(v) Infrastructure damage (pumps, aerators, huts etc.)			
(vi) Any other			